


2. University of Notre Dame Campus Notre Dame, Indiana University of Notre Dame Photograph Service MAR 8 1978 1976 "French Quarter" from the east (nos. 34, 77, & 35 on campus map; nos. 2, 3, 4, in Description)

St. Joseph County 19 4



- 4. University of Notre Dame Campus Notre Dame, Indiana University of Notre Dame Photograph Service 1975 Sacred Heart Church, viewed from southeast. (No. 29 on campus map; no. 5 in Description) MAR 8 1978
 - MAY 2 3 1978
 - St. Joseph County




15. University of Notre Dame Campus Notre Dame, Indiana University of Notre Dame Photograph MAR 8 1978 Service 1972 Law School, viewed from northwest (No. 37 on campus map; no. 22 in Description)

219 MAY 2 3 1978 13 . JosEph County




16. University of Notre Dame Campus Notre Dame, Indiana University of Notre Dame Photograph Service MAR 8 1978 1976 Alumni & Dillon Halls, viewed from north (Nos. 23 & 20 on campus map; nos. 25 & 24 in Description) MAY 2 3 1978 19 A 19 St. Joseph County



17. University of Notre Dame Campus MAR 8 1978 Notre Dame, Indiana University of Notre Dame Photograph Service, 1976 Haves-Healy & Business Administration Bldg., viewed from the northwest. (Nos. 88 & 40 on campus map; nos. 30 & 27 in Description)

14 919 MAY 2 1978 54. Joseph Canty



18. University of Notre Dame Campus Notre Dame, Indiana University of Notre Dame Photograph Service 1976 MAR 8 1978 Hayes-Healy & Business Administration Blda. viewed from west. (Nos. 88&40 on campus map; nos. 30&27 in Descrip.)

. . . 3.5 1 1 15 219 . Joseph County





UNIVERSITY OF NOTRE DAMECAMPUS / WASHINGTON HALL St. Joseph County, Indiana

View from the south

NATIONAL REGISTER OF HISTORIC PLACES